### ROUTE 2 Weekday : Framingham Circuit - Clockwise Fare Information



### MetroWest Regional Transit Authority

Adult: Senior (65 years of age or older\*): Individuals with Disabilities: Student with valid student ID: Children under 6 (with adult): Active Duty men & women in uniform: Cash // CatchCard \$1.50 // \$1.25 \$0.75 // \$0.70 \$0.75 // \$0.70 \$1.00 // N/A Free Free

\*To recieve the senior discount, a photo ID with birth date listed must be presented. MBTA Access Card, Medicare Card, or MWRTA TAP Pass are accepted as proof of elegibility.

Children under 12 years old may not ride unaccompanied.

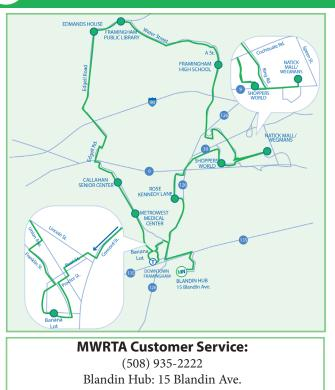
# **Transfers / Connections**

Transfer slips are available on all MWRTA buses and are good for one transfer going in the same direction within the MWRTA bus system only. Transfers are not compatable with the MBTA system. One transfer per paid fare is issued upon request, and must be presented to the next driver within 90 minutes.


Riders can connect to the MBTA Commuter Rails in Downtown Framingham, West Natick, Natick Center, Ashland, and Southborough, as well as the MBTA Green Line at Woodland.

### There is no service provided on the following holidays:

New Year's Day, Patriot's Day, Memorial Day, Independence Day, Thanksgiving Day, Christmas Day.



Framingham, MA 01702 www.mwrta.com



& Google Play stores!



Scan QR code with your phone to go to the MWRTA website.



v. 6.2024

			AM	[			<u>PM</u>						
Blandin Hub (15 Blandin Ave.)	6:30	~	~	~	2	2	2	2:05	2	2	2	~	
Banana Lot	6:45	7:50	8:50	9:55	11:00	12:05	1:10	2:15	3:20	4:35	5:50	7:00	
MetroWest Medical Center	6:49	7:53	8:53	9:58	11:03	12:08	1:14	2:19	3:23	4:39	5:54	7:03	
Callahan Center	6:52	7:56	8:56	10:01	11:06	12:11	1:16	2:21	3:25	4:41	5:56	7:05	
Framingham Center	6:54	7:59	8:58	10:03	11:08	12:13	1:18	2:23	3:28	4:45	6:00	7:07	
Edmands House	6:59	8:04	9:03	10:08	11:13	12:18	1:23	2:28	3:33	4:51	6:06	7:12	
Nobscot Shopping Center	7:03	8:08	9:07	10:12	11:17	12:22	1:27	2:32	3:37	4:54	6:09	7:14	
Pinefield Shopping Center	7:07	8:12	9:11	10:16	11:21	12:26	1:31	2:36	3:41	4:58	6:13	7:18	
Framingham High School	7:09	8:14	9:13	10:18	11:23	12:28	1:33	2:38	3:44	5:01	6:16	7:21	
Super Stop & Shop	7:13	8:18	9:17	10:22	11:27	12:32	1:37	2:42	3:48	5:05	6:20	7:25	
Natick Mall (Wegmans)	7:23	8:28	9:27	10:32	11:37	12:42	1:47	2:52	3:58	5:15	6:30	7:30	
Shoppers World Bus Shelter	7:27	8:31	9:31	10:35	11:41	12:45	1:50	2:55	4:04	5:19	6:34	7:33	
Kohl's	7:28	8:33	9:32	10:36	11:42	12:46	1:51	2:56	4:06	5:20	6:35	7:34	
Arsenal Road Bus Stop	7:33	8:38	9:36	10:40	11:47	12:51	1:56	3:01	4:11	5:24	6:39	7:38	
Rose Kennedy Lane*	7:35	8:40	9:38	10:42	11:49	12:53	1:58	3:03	4:13	5:26	6:41	7:40	
Lincoln / Pearl Sts.	7:39	8:44	9:42	10:46	11:53	12:57	2:02	3:07	4:17	5:30	6:45	7:44	
Banana Lot	7:41	8:46	9:45	10:48	11:55	12:59	2:05	3:10	4:20	5:33	6:48	7:47	
Blandin Hub (15 Blandin Ave.)	~	~	~	~	~	2	2:15	~	~	~	~	8:00	

### Scheduled Times

Scheduled times are only approximate; please wait for the MWRTA ten minutes in advance of scheduled times to assure not missing the bus.

For up to the minute bus information call the MWRTA at (508) 935-2222, or

visit www.mwrta.com for GPS tracking.

The MWRTA uses the Flag Down System which allows buses to stop anywhere along their routes to pick up passengers, where it is safe to do so. Passengers can hail MWRTA buses by waving.

#### <u>Transfers</u>

Route 2 passengers can make the following transfers: Routes 1, 3, 4 North, 9, 10, & 11 at Natick Mall (Wegmans) Bus Shelter, Routes 3, 4 North, 7, 9, & 15 at the Banana Lot. Route 2 passengers may get picked up or dropped off for Logan Express at the Shopper's World Bus Shelter. Route 2 passengers can request a deviation to St. Patrick's Manor by calling (508) 935 - 2222 \*Stop may <u>NOT</u> be serviced due to snow/ice. Banana Lot is the Framingham MBTA Commuter Rail Station Northside Parking Lot WADXENW

**4 NORTH** 

ROUTE

# ROUTE 4 NORTH WEEKDAY

### MetroWest Regional Transportation Authority

# **Fare Information**

	Cash	CatchCard	Monthly Pass
Adult:	\$1.50	\$1.25	\$20.00
Senior (65 years of age or older*):	\$0.75	\$0.70	\$10.00
Individuals with Disabilities:	\$0.75	\$0.70	\$10.00
Student with valid student ID:	\$1.00	N/A	N/A
Children under 6 (with adult):	Free		
Active Duty men & women in uniform:	Free		

\*To recieve the senior discount, a photo ID with birth date listed must be presented. MBTA Access Card, Medicare Card, or MWRTA TAP Pass are accepted as proof of elegibility.

Children under 12 years old may not ride unaccompanied.

Catch Cards can be obtained from drivers on the bus, or at the MWRTA Blandin Hub.

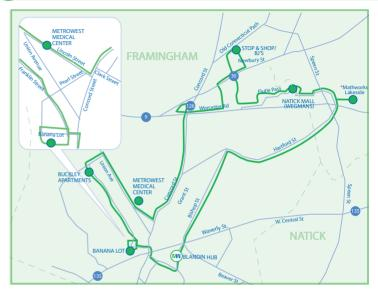
# **Transfers / Connections**

Transfer slips are available on all MWRTA buses and are good for one transfer going in the same direction within the MWRTA bus system only. Transfers are not compatable with the MBTA system. One transfer per paid fare is issued upon request, and must be presented to the next driver within 90 minutes.

Riders can connect to the MBTA Commuter Rails in Downtown Framingham, West Natick, Natick Center, Ashland, and Southborough, as well as the MBTA Green Line at Woodland.

#### There is no service provided on the following holidays:

New Year's Day, Easter, Patriot's Day, Memorial Day, Independence Day, Thanksgiving Day, Christmas Day.



### **MWRTA Customer Service:**

(508) 935-2222 Blandin Hub: 15 Blandin Ave. Framingham, MA 01702

www.mwrta.com





**MN** 

Download the MWRTA CATCH App on Apple & Google Play stores!





# **ROUTE 4 NORTH Weekday Service**



v 6.2024

					٨	М								PM			0.2021
Blandin Hub (15 Blandin Ave.)	7:05	7:35	8:05	8:35	9:05	9:35	10:05	10:35	11:05	11:35	12:05	12:35	1:05	1:35	2:05	2:35	3:05
Mathworks Lakeside	7:14	7:44	8:14	8:44	9:14	9:44	10:14	10:44	11:14	11:44	12:14	12:44	1:14	1:44	2:14	2:44	3:14
Cloverleaf Mall	7:16	7:46	8:16	8:46	9:16	9:46	10:16	10:46	11:16	11:46	12:16	12:46	1:16	1:46	2:16	2:46	3:16
Natick Mall (Wegmans Shelter)	7:22	7:52	8:22	8:52	9:22	9:52	10:22	10:52	11:22	11:52	12:22	12:52	1:22	1:52	2:22	2:52	3:22
Shopper's World Bus Shelter	7:26	7:56	8:26	8:56	9:26	9:56	10:26	10:56	11:26	11:56	12:26	12:56	1:26	11:56	2:26	2:56	3:26
Kohl's Bus Shelter	7:28	7:58	8:28	8:58	9:28	9:58	10:28	10:58	11:28	11:58	12:28	12:58	1:28	1:58	2:28	2:58	3:28
Stop and Shop / BJ's	7:33	8:03	8:33	9:03	9:33	10:03	10:33	11:03	11:33	12:03	12:33	1:03	1:33	2:03	2:33	3:03	3:33
Walmart	7:37	8:07	8:37	9:07	9:37	10:07	10:37	11:07	11:37	12:07	12:37	1:07	1:37	2:07	2:37	3:07	3:37
Concord St. / Anzio Rd.	7:40	8:10	8:41	9:10	9:41	10:10	10:31	11:10	11:41	12:10	12:41	1:10	1:41	2:10	2:41	3:10	3:40
MetroWest Medical Center	7:44	8:14	8:44	9:14	9:44	10:14	10:44	11:14	11:44	12:14	12:44	1:14	1:44	2:14	2:44	3:14	3:44
Buckley Apartments (Franklin St.)	7:47	8:17	8:47	9:17	9:47	10:17	10:47	11:17	11:47	12:17	12:47	1:17	1:47	2:17	2:47	3:17	3:47
Banana Lot	7:52	8:22	8:52	9:22	9:52	10:22	10:52	11:22	11:52	12:22	12:52	1:22	1:52	2:22	2:52	3:22	3:52
Blandin Hub (15 Blandin Ave.)	7:58	8:28	8:58	9:28	9:58	10:28	10:58	11:28	11:58	12:28	12:58	1:28	1:58	2:28	2:58	3:28	3:58
									PM								
Blandin Hub (15 Blandin Ave.)	3:35	4:05	4:25	4:45	5:05	5:25	5:45	6:05	6:25	6:45	7:05	7:25	7:45	8:05	8:25	9:05	10:05
Mathworks Lakeside	3:44	4:14	4:35	4:54	5:15	5:35	5:55	6:14	6:34	6:54	7:14	7:34	7:54	~	~	~	~
Cloverleaf Mall	3:46	4:16	4:37	4:56	5:17	5:37	5:57	6:16	6:36	6:56	7:16	7:36	7:56	8:16	8:36	9:16	10:16
Natick Mall (Wegmans Shelter)	3:52	4:22	4:42	5:02	5:22	5:52	6:02	6:22	6:42	7:02	7:22	7:42	8:02	8:22	8:42	9:22	10:22
Shopper's World Bus Shelter	3:56	4:26	4:46	5:06	5:26	5:46	6:06	6:26	6:46	7:06	7:26	7:46	8:06	8:26	8:46	9:26	10:26
Kohl's Bus Shelter	3:58	4:28	4:48	5:08	5:28	5:48	6:08	6:28	6:48	7:08	7:28	7:48	8:08	8:28	8:48	9:28	10:28
Stop and Shop / BJ's	4:03	4:33	4:53	5:13	5:33	5:53	6:13	6:33	6:53	7:13	7:33	7:53	8:12	8:33	8:52	9:33	10:32
Walmart	4:07	4:37	4:57	5:17	5:37	5:57	6:17	6:37	6:57	7:17	7:37	7:57	8:16	8:37	8:56	9:37	10:36
Concord St. / Anzio Rd.	4:10	4:40	5:00	5:20	5:49	6:00	6:20	6:40	7:00	7:20	7:40	8:00	8:19	8:40	8:59	9:40	10:39
MetroWest Medical Center	4:14	4:44	5:04	5:24	5:44	6:04	6:24	6:44	7:04	7:24	7:44	8:04	8:23	8:44	9:03	9:44	10:43
Buckley Apartments (Franklin St.)	4:17	4:47	5:07	5:27	5:47	6:07	6:27	6:47	7:07	7:27	7:47	8:07	8:26	8:47	9:06	9:47	10:45
Banana Lot	4:22	4:52	5:12	5:32	5:52	6:12	6:32	6:52	7:12	7:32	7:52	8:12	8:31	8:52	9:11	9:52	10:51
Blandin Hub (15 Blandin Ave.)	4:28	4:58	5:18	5:38	5:58	6:18	6:38	6:58	7:18	7:38	7:58	8:18	8:37	8:58	9:17	9:58	10:57

#### Information

Scheduled times are only approximate; please wait for the MWRTA ten minutes in advance of schedule times to assure not missing the bus.

For up to the minute bus information, call the MWRTA at (508) 935-2222 or visit www. MWRTA.com for GPS Tracking.

The MWRTA uses the Flag Down System which allows buses to stop anywhere along their routes to pick up passengers, where it is safe to do so. Passengers can hail MWRTA buses by waving.

#### Transfers

Route 4 North passengers can make the following transfers:

Routes 1, 2, 3, 9, 10, & 11 at the Natick Mall

Routes 2 & 3 at the MetroWest Medical Center

Routes 4 South, 5, 6, 10, & 11 at the Blandin Hub (15 Blandin Ave.)

Routes 2, 3, & 7 at the Banana Lot

# **ROUTE 4 North Weekend**

#### MetroWest Regional Transportation Authority

# **Fare Information**

	Cash	CatchCard	Monthly Pass
Adult:	\$1.50	\$1.25	\$20.00
Senior (65 years of age or older*):	\$0.75	\$0.70	\$10.00
Individuals with Disabilities:	\$0.75	\$0.70	\$10.00
Student with valid student ID:	\$1.00	N/A	N/A
Children under 6 (with adult):	Free		
Active Duty men & women in uniform:	Free		

\*To recieve the senior discount, a photo ID with birth date listed must be presented. MBTA Access Card, Medicare Card, or MWRTA TAP Pass are accepted as proof of elegibility.

Children under 12 years old may not ride unaccompanied.

Catch Cards can be obtained from drivers on the bus, or at the MWRTA Blandin Hub.

# **Transfers / Connections**

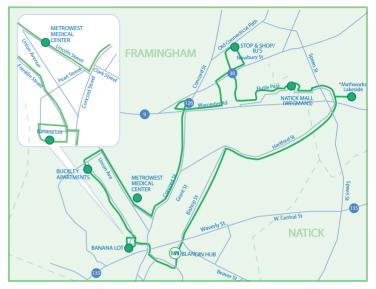
Transfer slips are available on all MWRTA buses and are good for one transfer going in the same direction within the MWRTA bus system only. Transfers are not compatable with the MBTA system. One transfer per paid fare is issued upon request, and must be presented to the next driver within 90 minutes.

Riders can connect to the MBTA Commuter Rails in Downtown Framingham, West Natick, Natick Center, Ashland, and Southborough, as well as the MBTA Green Line at Woodland.

For MBTA schedule and service information, please call (617) 222-3200.

#### There is no service provided on the following holidays:

New Year's Day, Easter, Patriot's Day, Memorial Day, Independence Day, Thanksgiving Day, Christmas Day.









v. 6.2024

		AM				PM		
Blandin Hub (15 Blandin Ave.)	9:05	10:05	11:05	12:05	1:05	2:05	3:05	4:05
Cloverleaf Mall	9:17	10:17	11:17	12:17	1:17	2:17	3:17	4:17
Natick Mall (Wegmans Shelter)	9:19	10:19	11:19	12:19	1:19	2:19	3:19	4:19
Shopper's World Bus Shelter	9:25	10:25	11:25	12:25	1:25	2:25	3:25	4:23
Kohl's Bus Shelter	9:27	10:27	11:27	12:27	1:27	2:27	3:27	4:27
Stop and Shop / BJ's	9:32	10:32	11:32	12:32	1:32	2:32	3:32	4:32
Walmart	9:36	10:36	11:36	12:36	1:36	2:36	3:36	4:36
Concord St. / Anzio Rd.	9:39	10:39	11:39	12:39	1:39	2:39	3:39	4:39
MetroWest Medical Center	9:43	10:43	11:43	12:43	1:43	2:43	3:43	4:48
Buckley Apartments (Franklin St.)	9:46	10:46	11:46	12:46	1:46	2:46	3:46	4:52
Banana Lot	9:52	10:52	11:52	12:52	1:52	2:52	3:52	4:57
Blandin Hub (15 Blandin Ave.)	9:58	10:58	11:58	12:58	1:58	2:58	3:58	5:05

### Transfers

Route 4 North Weekend passengers can make the following transfers: Routes 2, 3, & 11 at the Natick Mall

(Wegmans Shelter)

Routes 2 & 3 at the MetroWest

Medical Center

Routes 4 South, & 11 at the

Blandin Hub (15 Blandin Ave.)

Routes 2, 3, & 7 at the Banana Lot

### Information

Schedule times are only approximate; please wait for the MWRTA ten minutes in advance of schedule times to assure not missing the bus.

For up to the minute bus information, call MWRTA Customer Service at (508) 935-2222 or visit www. MWRTA.com for GPS Tracking.

The MWRTA uses the Flag Down System which allows buses to stop anywhere along their routes to pick up passengers, where it is safe to do so. Passengers can hail MWRTA buses by waving.

# ROUTE 4 SOUTH WEEKDAY

### MetroWest Regional Transportation Authority

(MA)

# **Fare Information**

	Cash	CatchCard	Monthly Pass
Adult:	\$1.50	\$1.25	\$20.00
Senior (65 years of age or older*):	\$0.75	\$0.70	\$10.00
Individuals with Disabilities:	\$0.75	\$0.70	\$10.00
Student with valid student ID:	\$1.00	N/A	N/A
Children under 6 (with adult):	Free		
Active Duty men & women in uniform:	Free		

\*To recieve the senior discount, a photo ID with birth date listed must be presented. MBTA Access Card, Medicare Card, or MWRTA TAP Pass are accepted as proof of elegibility.

Children under 12 years old may not ride unaccompanied.

Catch Cards can be obtained from drivers on the bus, or at the MWRTA Blandin Hub.

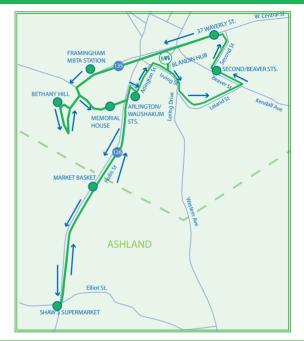
# **Transfers / Connections**

Transfer slips are available on all MWRTA buses and are good for one transfer going in the same direction within the MWRTA bus system only. Transfers are not compatable with the MBTA system. One transfer per paid fare is issued upon request, and must be presented to the next driver within 90 minutes.

Riders can connect to the MBTA Commuter Rails in Downtown Framingham, West Natick, Natick Center, Ashland, and Southborough, as well as the MBTA Green Line at Woodland.

### There is no service provided on the following holidays:

New Year's Day, Easter, Patriot's Day, Memorial Day, Independence Day, Thanksgiving Day, Christmas Day.



### **MWRTA Customer Service:**

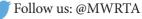
(508) 935-2222 Blandin Hub: 15 Blandin Ave. Framingham, MA 01702

www.mwrta.com

Download the MWRTA

CATCH App on Apple

& Google Play stores!





Scan QR code with your phone to go to the MWRTA website.



# **ROUTE 4 SOUTH Weekday Service**



v. 6.2024

#### AM

Blandin Hub (15 Blandin Ave.)	6:10	6:50	7:32	7:54	8:15	8:37	8:58	9:19	9:40	10:03	10:25	10:48	11:10
Second St at the Rec Center	6:14	6:54	7:36	7:58	8:19	8:41	9:02	9:23	9:44	10:07	10:29	10:52	11:14
Waverly St. at N+1 Cyclery	6:16	6:56	7:38	8:00	8:21	8:43	9:04	9:25	9:46	10:09	10:31	10:54	11:16
Framingham Commuter Rail Station	6:20	7:00	7:42	8:04	8:25	8:47	9:08	9:29	9:50	10:13	10:35	10:58	11:20
Bethany Hill*	6:23	7:04	7:46	8:08	8:29	8:51	9:12	9:33	9:54	10:17	10:39	11:02	11:24
Memorial House	6:27	7:08	7:50	8:11	8:32	8:54	9:15	9:36	9:57	10:20	10:42	11:05	11:27
Market Basket Plaza at Big Lots	6:31	7:12	7:54	8:15	8:36	8:58	9:19	9:40	10:01	10:24	10:46	11:09	11:31
Shaw's	6:35	7:16	7:58	8:19	8:40	9:02	9:23	9:44	10:05	10:28	10:50	11:13	11:35
Waushakum / Arlington St.	6:42	7:23	8:05	8:26	8:47	9:09	9:30	9:51	10:12	10:35	10:57	11:20	11:42
Blandin Hub (15 Blandin Ave.)	6:45	7:26	8:08	8:29	8:50	9:12	9:33	9:54	10:15	10:38	11:00	11:23	11:45

PM

Blandin Hub (15 Blandin Ave.)	11:55	12:40	1:25	2:15	2:38	3:00	3:24	3:48	4:14	4:40	5:04	5:28	5:53	6:18	7:10	8:00	8:50	9:35
Beaver / Second Sts.	11:59	12:44	1:29	2:19	2:43	3:05	3:29	3:53	4:19	4:45	5:09	5:33	5:57	6:22	7:14	8:04	8:54	9:39
Waverly St. at N+1 Cyclery	12:01	12:46	1:31	2:22	2:46	3:08	3:32	3:56	4:22	4:48	5:12	5:36	5:59	6:24	7:17	8:07	8:57	9:42
Framingham Commuter Rail Station	12:05	12:50	1:35	2:26	2:51	3:13	3:37	4:01	4:27	4:53	5:18	5:42	6:04	6:29	7:22	8:12	9:02	9:47
Bethany Hill*	12:09	12:54	1:39	2:30	2:55	3:17	3:41	4:05	4:31	4:57	5:22	5:46	6:08	6:33	7:26	8:16	9:06	9:58
Memorial House	12:12	12:57	1:42	2:33	2:59	3:21	3:45	4:09	4:35	5:01	5:25	5:49	6:11	6:36	7:29	8:19	9:09	10:01
Market Basket Plaza at Big Lots	12:16	1:01	1:46	2:37	3:04	3:26	3:50	4:14	4:40	5:06	5:29	5:53	6:15	6:40	7:33	8:23	9:13	10:05
Shaw's	12:20	1:05	1:50	2:41	3:09	3:31	3:55	4:19	4:45	5:11	5:34	5:58	6:19	6:44	7:37	8:27	9:17	10:09
Waushakum / Arlington St.	12:27	1:12	1:57	2:48	3:16	3:38	4:02	4:26	4:52	5:18	5:42	6:05	6:28	6:51	7:44	8:34	9:24	10:16
Blandin Hub (15 Blandin Ave.)	12:30	1:15	2:00	2:51	3:20	3:42	4:06	4:30	4:55	5:21	5:46	6:09	6:37	7:00	7:53	8:43	9:33	10:25

#### **Transfers**

Route 4 South passengers can make the following transfers: Routes 4N, 5, 6, 10, & 11 at the Blandin Hub, Routes 5 & 6 at the Framingham MBTA Station, Route 6 at Shaw's or Market Basket. \*Stop may NOT be serviced due to snow/ice.

#### **Scheduled Times**

Scheduled times are only approximate; please wait for the MWRTA ten minutes in advance of scheduled times to ensure not missing the bus.

The MWRTA uses the Flag Down System which allows buses to stop anywhere along their routes to pick up passengers, where it is safe to do so. Passengers can hail MWRTA buses by waving.

# ROUTE 7 WEEKDAY

### MetroWest Regional Transportation Authority

# **Fare Information**

	Cash	CatchCard	Monthly Pass
Adult:	\$1.50	\$1.25	\$20.00
Senior (65 years of age or older*):	\$0.75	\$0.70	\$10.00
Individuals with Disabilities:	\$0.75	\$0.70	\$10.00
Student with valid student ID:	\$1.00	N/A	N/A
Children under 6 (with adult):	Free		
Active Duty men & women in uniform:	Free		

\*To recieve the senior discount, a photo ID with birth date listed must be presented. MBTA Access Card, Medicare Card, or MWRTA TAP Pass are accepted as proof of elegibility.

Children under 12 years old may not ride unaccompanied.

Catch Cards can be obtained from drivers on the bus, or at the MWRTA Blandin Hub.

# Transfers / Connections

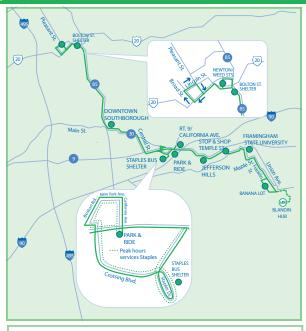
Transfer slips are available on all MWRTA buses and are good for one transfer going in the same direction within the MWRTA bus system only. Transfers are not compatable with the MBTA system. One transfer per paid fare is issued upon request, and must be presented to the next driver within 90 minutes.

Riders can connect to the MBTA Commuter Rails in Downtown Framingham, West Natick, Natick Center, Ashland, and Southborough, as well as the MBTA Green Line at Woodland.

For MBTA schedule and service information, please call (617) 222-3200.

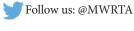
#### There is no service provided on the following holidays:

New Year's Day, Easter, Patriot's Day, Memorial Day, Independence Day, Thanksgiving Day, Christmas Day.





www.mwrta.com





Download the MWRTA CATCH App on Apple & Google Play stores!



Scan QR code with your phone to go to the MWRTA website.

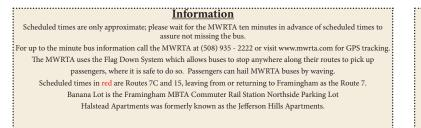


# **ROUTE 7** Weekday Service



v. 6.2024

<u>Outbound</u>					<u>A</u>	M												]	PM								
Blandin Hub (15 Blandin Ave.)	5:30	6:15	6:40	7:00	~	~	~	~	~	~	12:00	1:00	1:45	1:47	~	3:30	~	~	~	~	~	~	~	~	~	~	1
Banana Lot	5:37	6:22	6:50	7:10	7:35	8:15	8:35	9:20	9:47	10:50	12:10	1:10	1:50	1:50	3:15	3:35	4:05	4:40	5:30	5:50	6:20	7:00	7:44	8:19	9:15	9:40	1
FSU / McCarthy Center	5:43	6:28	6:56	7:16	7:41	8:21	8:41	9:26	9:53	10:56	12:15	1:15	1:56	~	3:21	3:41	4:11	4:46	5:36	5:56	6:26	7:06	7:50	8:25	9:21	9:46	
Stop & Shop / Temple St.	5:49	6:34	7:02	7:22	7:47	8:27	8:47	9:32	9:59	11:02	12:20	1:20	2:02	~	3:27	3:47	4:17	4:52	5:42	6:02	6:32	7:12	7:56	8:31	9:27	9:52	
The Green at 9/90 Apartments*	5:55	6:40	~	7:28	7:53	8:33	8:53	9:38	10:05	11:08	12:25	1:25	2:08	~	3:33	3:53	4:23	4:58	5:48	6:08	6:38	7:18	8:02	8:37	9:33	9:58	
Staples Bus Shelter	6:01	6:46	~	7:34	7:59	8:39	8:59	9:44	10:11	11:14	12:30	1:30	2:14	~	3:39	3:59	4:29	5:04	5:54	6:14	6:44	~	~	~	~	~	
New York Ave	6:06	6:51	~	7:38	8:05	8:43	9:04	9:48	10:16	11:19	12:34	1:35	2:19	~	3:44	4:04	4:34	5:10	6:00	6:19	6:49	~	~	~	~	~	
Route 9 Park and Ride	6:13	6:58	~	7:46	8:11	8:50	9:11	9:54	10:24	11:26	12:38	1:40	2:25	~	3:49	4:09	4:40	5:15	6:06	6:25	6:53	~	8:07	8:42	9:38	10:04	F.
Downtown Southborough	6:23	7:08	~	~	8:21	~	9:21	~	10:34	11:36	12:46	1:48	2:36	~	4:01	~	4:51	~	6:16	~	7:04	~	8:17	~	~	~	
Main St. (Marlborough)	6:31	7:16	7:26	~	8:29	~	9:29	~	10:42	11:44	12:54	1:56	2:44	~	4:09	~	4:59	~	6:24	~	7:12	~	8:25	~	~	~	
Academy Knoll / Broad St.	6:37	7:22	~	~	8:35	~	9:35	~	10:48	11:50	1:00	2:02	2:50	~	4:15	~	5:05	~	6:30	~	7:18	~	8:31	~	~	~	
Newton / Weed Sts.	6:39	7:27	~	~	8:40	~	9:40	~	10:53	11:55	1:05	2:07	2:55	2:17	4:20	~	5:10	~	6:35	~	7:23	~	8:36	~	~	10:18	6
Inbound					A	<u>4M</u>												F	<u>M</u>								
Newton / Weed Sts.	6:40	7:30	~	~	~	8:43	~	9:43	10:55	11:58	1:05	2:10	2:14	2:58	~	4:23	~	5:13	<u>~</u>	6:36	~	7:26	8:38	~	~		10:20
Newton / Weed Sts. Bolton St. Bus Shelter	6:43	7:33	~ ~	~ ~		8:43 8:46	~ ~	9:46	10:58	12:01	1:08	2:13	2:14 ~	3:01	2 2	4:26	~ ~	5:13 5:16		6:39	~ ~	7:29	8:41	~ ~		~ 10:08	10:20 ~
Newton / Weed Sts. Bolton St. Bus Shelter Downtown Southborough	6:43 6:52	7:33 7:44			~	8:43 8:46 8:57		9:46 9:57	10:58 11:09	12:01 12:12	1:08 1:19	2:13 2:24		3:01 3:12		4:26 4:37		5:13 5:16 5:27	~	6:39 6:50							
Newton / Weed Sts. Bolton St. Bus Shelter Downtown Southborough Stapes Bus Shelter	6:43 6:52 7:03	7:33 7:44 7:55	~ ~	~ ~ ~	~ ~ ~ ~	8:43 8:46 8:57 9:08	~	9:46 9:57 10:08	10:58 11:09 11:20	12:01 12:12 12:23	1:08 1:19 1:30	2:13 2:24 2:35	~ ~ ~	3:01 3:12 3:23	~ ~ ~	4:26 4:37 4:48	~	5:13 5:16 5:27 5:38	~ ~ ~ ~	6:39 6:50 7:01	~	7:29	8:41	~	~	10:08	~
Newton / Weed Sts. Bolton St. Bus Shelter Downtown Southborough Stapes Bus Shelter New York Ave	6:43 6:52 7:03 7:07	7:33 7:44 7:55 8:01	~ ~ ~ ~	~ ~ ~	~ ~ ~ ~ ~	8:43 8:46 8:57 9:08 9:12	~ ~ ~ ~	9:46 9:57 10:08 10:12	10:58 11:09 11:20 11:25	12:01 12:12 12:23 12:26	1:08 1:19 1:30 1:34	2:13 2:24 2:35 2:40	~	3:01 3:12 3:23 3:27	~ ~ ~	4:26 4:37 4:48 4:55	~ ~ ~ ~	5:13 5:16 5:27 5:38 5:43	~ ~ ~ ~	6:39 6:50 7:01 7:07	~ ~ ~	7:29 7:40 ~ ~	8:41 8:52 ~	~ ~ ~	~ ~ ~	10:08 ~ ~ ~	~ ~ ~ ~
Newton / Weed Sts. Bolton St. Bus Shelter Downtown Southborough Stapes Bus Shelter New York Ave Route 9 Park and Ride	6:43 6:52 7:03 7:07 7:12	7:33 7:44 7:55 8:01 8:06	~ ~ ~ ~	~ ~ ~ 7:46	~ ~ ~ ~ 8:50	8:43 8:46 8:57 9:08 9:12 9:19	~ ~ ~ 9:55	9:46 9:57 10:08 10:12 10:18	10:58 11:09 11:20 11:25 11:31	12:01 12:12 12:23 12:26 12:34	1:08 1:19 1:30 1:34 1:39	2:13 2:24 2:35 2:40 2:46	~ ~ ~ ~	3:01 3:12 3:23 3:27 3:33	~ ~ ~ 4:10	4:26 4:37 4:48 4:55 4:59	~ ~ ~ 5:16	5:13 5:16 5:27 5:38 5:43 5:48	~ ~ ~ ~ 6:27	6:39 6:50 7:01 7:07 7:12	2 2 2 2	7:29 7:40 ~ 7:48	8:41 8:52 ~ 9:05	~ ~ ~ 8:45	~ ~ ~ 9:39	10:08 ~ ~ ~ 10:21	~ ~ ~ 10:34
Newton / Weed Sts. Bolton St. Bus Shelter Downtown Southborough Stapes Bus Shelter New York Ave Route 9 Park and Ride The Green at 9/90 Apartments*	6:43 6:52 7:03 7:07 7:12 7:16	7:33 7:44 7:55 8:01 8:06 8:12	~ ~ ~ ~ ~	~ ~ ~ 7:46 7:52	~ ~ ~ 8:50 8:56	8:43 8:46 8:57 9:08 9:12 9:19 9:25	~ ~ ~ 9:55 10:01	9:46 9:57 10:08 10:12 10:18 10:25	10:58 11:09 11:20 11:25 11:31 11:37	12:01 12:12 12:23 12:26 12:34 12:38	1:08 1:19 1:30 1:34 1:39 1:46	2:13 2:24 2:35 2:40 2:46 2:52	2 2 2 2 2	3:01 3:12 3:23 3:27 3:33 3:40	~ ~ ~ 4:10 4:16	4:26 4:37 4:48 4:55 4:59 5:05	~ ~ ~ 5:16 5:22	5:13 5:16 5:27 5:38 5:43 5:43 5:48 5:55	~ ~ ~ 6:27 6:33	6:39 6:50 7:01 7:07 7:12 7:18	~ ~ ~ ~ 7:28	7:29 7:40 ~ 7:48 7:54	8:41 8:52 ~ 9:05 9:11	~ ~ ~ 8:45 8:51	~ ~ ~ 9:39 9:45	10:08 ~ ~ 10:21 10:24	~ ~ ~ 10:34 10:40
Newton / Weed Sts. Bolton St. Bus Shelter Downtown Southborough Stapes Bus Shelter New York Ave Route 9 Park and Ride The Green at 9/90 Apartments* Chapel Hill	6:43 6:52 7:03 7:07 7:12 7:16 7:17	7:33 7:44 7:55 8:01 8:06 8:12 8:14	~ ~ ~ ~ ~ ~ ~	~ ~ ~ 7:46 7:52 7:54	~ ~ ~ 8:50 8:56 8:58	8:43 8:46 8:57 9:08 9:12 9:19 9:25 9:27	~ ~ 9:55 10:01 10:03	9:46 9:57 10:08 10:12 10:18 10:25 10:27	10:58 11:09 11:20 11:25 11:31 11:37 11:39	12:01 12:12 12:23 12:26 12:34 12:38 12:40	1:08 1:19 1:30 1:34 1:39 1:46 1:48	2:13 2:24 2:35 2:40 2:46 2:52 2:52 2:54	~ ~ ~ ~ ~ ~	3:01 3:12 3:23 3:27 3:33 3:40 3:42	~ ~ 4:10 4:16 4:18	4:26 4:37 4:48 4:55 4:59 5:05 5:07	~ ~ 5:16 5:22 5:24	5:13 5:16 5:27 5:38 5:43 5:43 5:43 5:55 5:57	~ ~ ~ 6:27 6:33 6:36	6:39 6:50 7:01 7:07 7:12 7:18 7:21	~ ~ ~ 7:28 7:31	7:29 7:40 ~ 7:48 7:54 7:56	8:41 8:52 ~ 9:05 9:11 9:13	~ ~ 8:45 8:51 8:53	~ ~ 9:39 9:45 9:47	10:08 ~ ~ 10:21 10:24 10:26	~ ~ ~ 10:34 10:40 10:42
Newton / Weed Sts. Bolton St. Bus Shelter Downtown Southborough Stapes Bus Shelter New York Ave Route 9 Park and Ride The Green at 9/90 Apartments* Chapel Hill Stop & Shop / Temple St.	6:43 6:52 7:03 7:07 7:12 7:16 7:17 7:19	7:33 7:44 7:55 8:01 8:06 8:12 8:14 8:19		~ ~ 7:46 7:52 7:54 7:59	~ ~ ~ 8:50 8:56 8:58 9:03	8:43 8:46 8:57 9:08 9:12 9:19 9:25 9:27 9:27 9:32	~ ~ 9:55 10:01 10:03 10:08	9:46 9:57 10:08 10:12 10:18 10:25 10:27 10:34	10:58     11:09     11:20     11:25     11:31     11:37     11:39     11:44	12:01 12:12 12:23 12:26 12:34 12:38 12:40 12:45	1:08 1:19 1:30 1:34 1:39 1:46 1:48 1:53	2:13 2:24 2:35 2:40 2:46 2:52 2:54 2:59		3:01 3:12 3:23 3:27 3:33 3:40 3:42 3:47	~ ~ 4:10 4:16 4:18 4:23	4:26 4:37 4:48 4:55 4:59 5:05 5:07 5:12	~ ~ 5:16 5:22 5:24 5:29	5:13 5:16 5:27 5:38 5:43 5:43 5:55 5:57 6:02	~ ~ ~ 6:27 6:33 6:36 6:40	6:39 6:50 7:01 7:07 7:12 7:18 7:21 7:25	~ ~ ~ 7:28 7:31 7:35	7:29 7:40 ~ 7:48 7:54 7:56 8:01	8:41 8:52 ~ 9:05 9:11 9:13 9:18	~ ~ 8:45 8:51 8:53 8:58	~ ~ 9:39 9:45 9:47 9:52	10:08 ~ ~ 10:21 10:24 10:26 10:31	~ ~ 10:34 10:40 10:42 10:47
Newton / Weed Sts. Bolton St. Bus Shelter Downtown Southborough Stapes Bus Shelter New York Ave Route 9 Park and Ride The Green at 9/90 Apartments* Chapel Hill Stop & Shop / Temple St. FSU / McCarthy Center	6:43 6:52 7:03 7:07 7:12 7:16 7:17 7:19 7:23	7:33 7:44 7:55 8:01 8:06 8:12 8:14 8:19 8:25		~ ~ 7:46 7:52 7:54 7:59 8:05	~ ~ ~ 8:50 8:56 8:58 9:03 9:09	8:43 8:46 8:57 9:08 9:12 9:19 9:25 9:27 9:32 9:38	~ ~ 9:55 10:01 10:03 10:08 10:13	9:46 9:57 10:08 10:12 10:18 10:25 10:27 10:34 10:38	10:58     11:09     11:20     11:25     11:31     11:37     11:39     11:44     11:50	12:01   12:12   12:23   12:26   12:34   12:38   12:40   12:45   12:51	1:08 1:19 1:30 1:34 1:39 1:46 1:48 1:53 1:58	2:13 2:24 2:35 2:40 2:46 2:52 2:54 2:59 3:05		3:01 3:12 3:23 3:27 3:33 3:40 3:42 3:47 3:53	~ ~ 4:10 4:16 4:18 4:23 4:29	4:26 4:37 4:48 4:55 4:59 5:05 5:07 5:12 5:18	~ ~ 5:16 5:22 5:24 5:29 5:35	5:13 5:16 5:27 5:38 5:43 5:43 5:43 5:55 5:57 6:02 6:08	~ ~ 6:27 6:33 6:36 6:40 6:46	6:39 6:50 7:01 7:07 7:12 7:18 7:21 7:25 7:31	~ ~ ~ 7:28 7:31 7:35 7:41	7:29 7:40 ~ 7:48 7:54 7:56 8:01 8:07	8:41 8:52 ~ 9:05 9:11 9:13 9:18 9:24	~ ~ 8:45 8:51 8:53 8:58 9:04	~ ~ 9:39 9:45 9:47 9:52 9:58	10:08 ~ ~ 10:21 10:24 10:26 10:31 10:35	~ ~ 10:34 10:40 10:42 10:47 10:53
Newton / Weed Sts. Bolton St. Bus Shelter Downtown Southborough Stapes Bus Shelter New York Ave Route 9 Park and Ride The Green at 9/90 Apartments* Chapel Hill Stop & Shop / Temple St.	6:43 6:52 7:03 7:07 7:12 7:16 7:17 7:19	7:33 7:44 7:55 8:01 8:06 8:12 8:14 8:19		~ ~ 7:46 7:52 7:54 7:59	~ ~ ~ 8:50 8:56 8:58 9:03	8:43 8:46 8:57 9:08 9:12 9:19 9:25 9:27 9:32	~ ~ 9:55 10:01 10:03 10:08	9:46 9:57 10:08 10:12 10:18 10:25 10:27 10:34	10:58     11:09     11:20     11:25     11:31     11:37     11:39     11:44	12:01 12:12 12:23 12:26 12:34 12:38 12:40 12:45	1:08 1:19 1:30 1:34 1:39 1:46 1:48 1:53	2:13 2:24 2:35 2:40 2:46 2:52 2:54 2:59		3:01 3:12 3:23 3:27 3:33 3:40 3:42 3:47	~ ~ 4:10 4:16 4:18 4:23	4:26 4:37 4:48 4:55 4:59 5:05 5:07 5:12	~ ~ 5:16 5:22 5:24 5:29	5:13 5:16 5:27 5:38 5:43 5:43 5:55 5:57 6:02	~ ~ ~ 6:27 6:33 6:36 6:40	6:39 6:50 7:01 7:07 7:12 7:18 7:21 7:25	~ ~ ~ 7:28 7:31 7:35	7:29 7:40 ~ 7:48 7:54 7:56 8:01	8:41 8:52 ~ 9:05 9:11 9:13 9:18	~ ~ 8:45 8:51 8:53 8:58	~ ~ 9:39 9:45 9:47 9:52 9:58 10:05	10:08 ~ ~ 10:21 10:24 10:26 10:31 10:35 10:40	~ ~ 10:34 10:40 10:42 10:47



#### Transfers

Route 7 passengers can make the following transfers: Routes 2, 3, 4N at the Banana Lot,

Route 9 at 9/90 Apartments, California Ave, and Staples Bus Shelter

Route 7C, 15 and Hudson Catch Connect at Newton/Weed Sts.

# Route 11 Weekday Natick - Clockwise

### MetroWest Regional Transportation Authority

# **Fare Information**

	Cash	CatchCard	Monthly
Adult:	\$1.50	\$1.25	\$20.00
Senior (65 years of age or older*):	\$0.75	\$0.70	\$10.00
Individuals with Disabilities:	\$0.75	\$0.70	\$10.00
Student with valid student ID:	\$1.00	N/A	N/A
Children under 6 (with adult):	Free		
Active Duty men & women in uniform:	Free		

\*To recieve the senior discount, a photo ID with birth date listed must be presented. MBTA Access Card, Medicare Card, or MWRTA TAP Pass are accepted as proof of elegibility.

Children under 12 years old may not ride unaccompanied.

Catch Cards can be obtained from drivers on the bus, or at the MWRTA Blandin Hub.

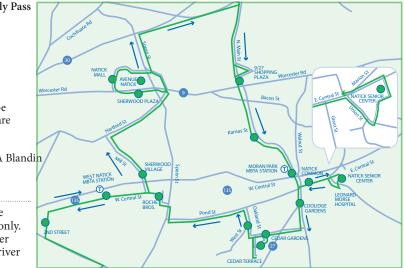
# **Transfers / Connections**

Transfer slips are available on all MWRTA buses and are good for one transfer going in the same direction within the MWRTA bus system only. Transfers are not compatable with the MBTA system. One transfer per paid fare is issued upon request, and must be presented to the next driver within 90 minutes.

Riders can connect to the MBTA Commuter Rails in Downtown Framingham, West Natick, Natick Center, Ashland, and Southborough, as well as the MBTA Green Line at Woodland.

For MBTA schedule and service information, please call (617) 222-3200.

### There is no service provided on the following holidays: New Year's Day, Easter, Patriot's Day, Memorial Day, Independence Day, Thanksgiving Day, Christmas Day.



**MWRTA Customer Service:** Ph: (508) 935-2222 Central Hub: 15 Blandin Ave. Framingham, MA 01702 Follow us: @MWRTA www.mwrta.com Download the MWRTA CATCH App on Apple





### **ROUTE 11 WEEKDAY Service**

	Blandin Hub (15 Blandin Ave.)	6:30	7:12	8:00	~	~	9:30	~	11:00	
	Second Street at the Rec. Center	6:35	7:19	8:05	~	~	9:35	~	11:05	
	Sherwood Village	6:43	7:25	8:13	8:23	9:23	9:43	10:23	11:13	
	Avenue at Natick Apartments	6:50	7:31	8:20	8:30	9:30	9:50	10:30	11:20	
	Natick Mall (Wegmans)	6:55	7:35	8:25	8:33	9:33	9:55	10:33	11:25	:
	Sherwood Plaza	7:00	7:38	8:30	8:36	9:36	10:00	10:36	11:30	
	9/27 Plaza at Panera	7:12	7:46	8:42	8:45	9:45	10:12	10:45	11:42	
Z	Natick Center MBTA at Mutual One	7:16	7:55	8:46	8:53	9:53	10:16	10:53	11:46	
AM	Natick Common Bus Shelter	7:20	7:59	8:50	8:57	9:57	10:20	10:57	11:50	
•	Leonard Morse Hospital	7:24	~	8:54	~	~	10:24	~	11:54	:
	Natick Community Center	7:30	~	9:00	~	~	10:30	~	12:00	÷
	Coolidge Gardens	7:34	8:04	9:04	9:02	10:02	10:34	11:02	12:04	
	Cedar Terrace - Upper Lot*	7:38	8:09	9:08	9:07	10:07	10:38	11:07	12:08	:
	Cedar Gardens - Bus Shelter	7:40	8:10	9:10	9:08	10:08	10:40	11:08	12:10	
	Roche Brothers	7:46	8:20	9:16	9:20	10:20	10:46	11:15	12:16	
	Second Street at the Rec. Center	7:50	~	9:20	~	~	10:50	11:19	12:20	:
	Blandin Hub (15 Blandin Ave.)	7:56	~	9:26	~	~	10:56	11:25	12:26	
	Discillar Link (15 Discillar Assoc)	12:30	2.00	2:19		3:45			5:30	7:15
	Blandin Hub (15 Blandin Ave.) Second Street at the Rec. Center	12:30	2:00	2:19	~	3:45	~	~		,
			2:06	2:24	~ 3:33	3:51	~ 4:27	~ 5:33	5:36 5:44	7:20
	Sherwood Village	12:43	2.14							
		10.50							-	
	Avenue at Natick Apartments	12:50	2:21	2:40	3:40	4:06	4:34	5:40	5:41	7:35
	Natick Mall (Wegmans)	12:55	2:21 2:26	2:40 2:43	3:40 3:43	4:06 4:11	4:34 4:39	5:40 5:45	5:41 5:56	7:35 7:40
	Natick Mall (Wegmans) Sherwood Plaza	12:55 1:00	2:21 2:26 2:31	2:40 2:43 2:46	3:40 3:43 3:46	4:06 4:11 4:16	4:34 4:39 4:46	5:40 5:45 5:52	5:41 5:56 6:01	7:35 7:40 7:45
M	Natick Mall (Wegmans) Sherwood Plaza	12:55 1:00 1:12	2:21 2:26 2:31 2:46	2:40 2:43 2:46 2:55	3:40 3:43 3:46 3:55	4:06 4:11 4:16 4:31	4:34 4:39 4:46 4:56	5:40 5:45 5:52 6:02	5:41 5:56 6:01 6:16	7:35 7:40 7:45 7:57
PM	Natick Mall (Wegmans) Sherwood Plaza 9/27 Plaza at Panera Natick Center MBTA at Mutual One	12:55 1:00 1:12 1:16	2:21 2:26 2:31 2:46 2:50	2:40 2:43 2:46 2:55 3:03	3:40 3:43 3:46 3:55 4:03	4:06 4:11 4:16 4:31 4:35	4:34 4:39 4:46 4:56 5:04	5:40 5:45 5:52 6:02 6:10	5:41 5:56 6:01 6:16 6:20	7:35 7:40 7:45 7:57 8:01
PM	Natick Mall (Wegmans) Sherwood Plaza 9/27 Plaza at Panera Natick Center MBTA at Mutual One Natick Common Bus Shelter	12:55 1:00 1:12 1:16 1:20	2:21 2:26 2:31 2:46 2:50 2:54	2:40 2:43 2:46 2:55 3:03 3:07	3:40 3:43 3:46 3:55 4:03 4:07	4:06 4:11 4:16 4:31 4:35 4:39	4:34 4:39 4:46 4:56 5:04 5:08	5:40 5:45 5:52 6:02 6:10 6:14	5:41 5:56 6:01 6:16 6:20 6:24	7:35 7:40 7:45 7:57 8:01 8:05
PM	Natick Mall (Wegmans) Sherwood Plaza 9/27 Plaza at Panera Natick Center MBTA at Mutual One Natick Common Bus Shelter Leonard Morse Hospital	12:55 1:00 1:12 1:16 1:20 1:24	2:21 2:26 2:31 2:46 2:50 2:54 3:00	2:40 2:43 2:46 2:55 3:03 3:07 ~	3:40 3:43 3:46 3:55 4:03 4:07 ~	4:06 4:11 4:16 4:31 4:35 4:39 4:45	4:34 4:39 4:46 4:56 5:04 5:08 ~	5:40 5:45 5:52 6:02 6:10 6:14 ~	5:41 5:56 6:01 6:16 6:20 6:24 6:30	7:35 7:40 7:45 7:57 8:01 8:05 8:09
PM	Natick Mall (Wegmans) Sherwood Plaza 9/27 Plaza at Panera Natick Center MBTA at Mutual One Natick Common Bus Shelter Leonard Morse Hospital Natick Community Center	12:55 1:00 1:12 1:16 1:20 1:24 1:30	2:21 2:26 2:31 2:46 2:50 2:54 3:00 3:07	2:40 2:43 2:46 2:55 3:03 3:07 ~ ~	3:40 3:43 3:46 3:55 4:03 4:07 ~	4:06 4:11 4:16 4:31 4:35 4:39 4:45 4:52	4:34 4:39 4:46 4:56 5:04 5:08 ~ ~	5:40 5:45 5:52 6:02 6:10 6:14 ~	5:41 5:56 6:01 6:16 6:20 6:24 6:30 6:37	7:35 7:40 7:45 7:57 8:01 8:05 8:09 8:13
PM	Natick Mall (Wegmans) Sherwood Plaza 9/27 Plaza at Panera Natick Center MBTA at Mutual One Natick Common Bus Shelter Leonard Morse Hospital Natick Community Center Coolidge Gardens	12:55 1:00 1:12 1:16 1:20 1:24 1:30 1:34	2:21 2:26 2:31 2:46 2:50 2:54 3:00 3:07 3:13	2:40 2:43 2:46 2:55 3:03 3:07 ~ 3:12	3:40 3:43 3:46 3:55 4:03 4:07 ~ 4:12	4:06 4:11 4:16 4:31 4:35 4:39 4:45 4:52 4:58	4:34 4:39 4:46 4:56 5:04 5:08 ~ 5:13	5:40 5:45 5:52 6:02 6:10 6:14 ~ 6:19	5:41 5:56 6:01 6:16 6:20 6:24 6:30 6:37 6:43	7:35 7:40 7:45 7:57 8:01 8:05 8:09 8:13 8:17
PM	Natick Mall (Wegmans) Sherwood Plaza 9/27 Plaza at Panera Natick Center MBTA at Mutual One Natick Common Bus Shelter Leonard Morse Hospital Natick Community Center Coolidge Gardens Cedar Terrace - Upper Lot*	12:55 1:00 1:12 1:16 1:20 1:24 1:30 1:34 1:38	2:21 2:26 2:31 2:46 2:50 2:54 3:00 3:07 3:13 3:17	2:40 2:43 2:46 2:55 3:03 3:07 ~ 3:12 3:17	3:40 3:43 3:46 3:55 4:03 4:07 ~ 4:12 4:17	4:06 4:11 4:16 4:31 4:35 4:39 4:45 4:52 4:58 5:02	4:34 4:39 4:46 4:56 5:04 5:08 ~ 5:13 5:13 5:18	5:40 5:45 5:52 6:02 6:10 6:14 ~ 6:14 ~ 6:19 6:24	5:41 5:56 6:01 6:16 6:20 6:24 6:30 6:37 6:43 6:47	7:35 7:40 7:45 7:57 8:01 8:05 8:09 8:13 8:17 8:21
PM	Natick Mall (Wegmans) Sherwood Plaza 9/27 Plaza at Panera Natick Center MBTA at Mutual One Natick Common Bus Shelter Leonard Morse Hospital Natick Community Center Coolidge Gardens Cedar Terrace - Upper Lot* Cedar Gardens - Bus Shelter	12:55 1:00 1:12 1:16 1:20 1:24 1:30 1:34 1:38 1:40	2:21 2:26 2:31 2:46 2:50 2:54 3:00 3:07 3:13 3:17 3:20	2:40 2:43 2:46 2:55 3:03 3:07 ~ 3:12 3:17 3:18	3:40 3:43 3:46 3:55 4:03 4:07 ~ 4:12 4:17 4:18	4:06 4:11 4:16 4:31 4:35 4:39 4:45 4:52 4:58 5:02 5:05	4:34 4:39 4:46 4:56 5:04 5:08 ~ 5:13 5:18 5:19	5:40 5:45 5:52 6:02 6:10 6:14 ~ 6:19 6:24 6:25	5:41 5:56 6:01 6:16 6:20 6:24 6:30 6:37 6:43 6:47 6:50	7:35 7:40 7:45 7:57 8:01 8:05 8:09 8:13 8:17 8:21 8:22
PM	Natick Mall (Wegmans) Sherwood Plaza 9/27 Plaza at Panera Natick Center MBTA at Mutual One Natick Common Bus Shelter Leonard Morse Hospital Natick Community Center Coolidge Gardens Cedar Terrace - Upper Lot* Cedar Gardens - Bus Shelter Roche Brothers	12:55 1:00 1:12 1:16 1:20 1:24 1:30 1:34 1:38 1:40 1:46	2:21 2:26 2:31 2:46 2:50 2:54 3:00 3:07 3:13 3:17 3:20 3:28	2:40 2:43 2:46 2:55 3:03 3:07 ~ 3:12 3:17 3:18 3:30	3:40 3:43 3:46 3:55 4:03 4:07 ~ 4:12 4:17 4:18 4:24	4:06 4:11 4:16 4:31 4:35 4:39 4:45 4:52 4:58 5:02 5:05 5:13	4:34 4:39 4:46 4:56 5:04 5:08 ~ 5:13 5:18 5:19 5:30	5:40 5:45 5:52 6:02 6:10 6:14 ~ 6:19 6:24 6:25 6:31	5:41     5:56     6:01     6:16     6:20     6:24     6:30     6:37     6:43     6:47     6:50     6:58	7:35 7:40 7:45 7:57 8:01 8:05 8:09 8:13 8:17 8:21 8:22 8:26
PM	Natick Mall (Wegmans) Sherwood Plaza 9/27 Plaza at Panera Natick Center MBTA at Mutual One Natick Common Bus Shelter Leonard Morse Hospital Natick Community Center Coolidge Gardens Cedar Terrace - Upper Lot* Cedar Gardens - Bus Shelter	12:55 1:00 1:12 1:16 1:20 1:24 1:30 1:34 1:38 1:40	2:21 2:26 2:31 2:46 2:50 2:54 3:00 3:07 3:13 3:17 3:20	2:40 2:43 2:46 2:55 3:03 3:07 ~ 3:12 3:17 3:18	3:40 3:43 3:46 3:55 4:03 4:07 ~ 4:12 4:17 4:18	4:06 4:11 4:16 4:31 4:35 4:39 4:45 4:52 4:58 5:02 5:05	4:34 4:39 4:46 4:56 5:04 5:08 ~ 5:13 5:18 5:19	5:40 5:45 5:52 6:02 6:10 6:14 ~ 6:19 6:24 6:25	5:41 5:56 6:01 6:16 6:20 6:24 6:30 6:37 6:43 6:47 6:50	7:35 7:40 7:45 7:57 8:01 8:05 8:09 8:13 8:17 8:21 8:22

v 6.2024 Transfers Route 11 passengers can make the following transfers: Routes 4N, 4S, 5, and 6 at the Blandin Hub.; 1, 2, 3, and 4N at the Natick Mall (Wegmans) Shelter); Catch Connect at the Natick Community Center; \*Stop may NOT be serviced due to snow/ice.

### Scheduled Times

Scheduled times are only approximate; please wait for the MWRTA ten minutes in advance of scheduled times to assure not missing the bus.

For up to the minute bus information call the MWRTA at 508-935-2222 or visit www.mwrta.com for GPS tracking.

The MWRTA uses the Flag Down System which allows buses to stop anywhere along their routes to pick up passengers, where it is safe to do so. Passengers can hail MWRTA buses by waving.